Rhinesmith, Robin

From: Rhinesmith, Robin <Robin.Rhinesmith@dot.state.fl.us>

Sent: Tuesday, February 19, 2013 2:01 PM

To: Novotny, Jeffrey S.

Subject: FW: FPN 258736-2 - I-75 from north of CR 54 to north of SR 52 - Advance to Construction Reevaluation

Sincerely,

Robin M. Rhinesmith

Environmental Administrator Intermodal Systems Development District Seven (813)975-6496 phone (813) 975-6443 fax

robin.rhinesmith@dot.state.fl.us

From: Nahir.DeTizio@dot.gov [mailto:Nahir.DeTizio@dot.gov]

Sent: Wednesday, February 06, 2013 9:01 AM

To: Rhinesmith, Robin

Cc: Bogen, Kirk

Subject: RE: FPN 258736-2 - I-75 from north of CR 54 to north of SR 52 - Advance to Construction Reevaluation

Robin:

I concur with the District's determination.

Thanks,

Nahir M. DeTizio District 7 Transportation Engineer FHWA-Florida Division 545 John Knox Road, Suite 200 Tallahassee, FL 32303

Phone (850) 553-2237 Fax (850) 942-9691 nahir.detizio@dot.gov

From: Rhinesmith, Robin [mailto:Robin.Rhinesmith@dot.state.fl.us]

Sent: Wednesday, January 09, 2013 10:21 AM

To: DeTizio, Nahir (FHWA)

Cc: Bogen, Kirk

Subject: FPN 258736-2 - I-75 from north of CR 54 to north of SR 52 - Advance to Construction Reevaluation

To: David Hawk, Acting Division Administrator - FHWA Florida Division

Attention: Nahir DeTizio, District 7 Transportation Engineer

January 9, 2013

ADVANCE TO CONSTRUCTION REEVALUATION

Original Type 2 Categorical Exclusion project limits: I-75 from south of State Road (SR) 56 to north of SR 52

Financial Project No.: 258736-1

Federal Aid Project No.: NH-75-1(91)275

Segment being advanced:

I-75 from north of County Road (CR) 54 to north of SR 52

Financial Project No.: 258736-2 Federal Aid Project No.: NH-75-1(91)275

The Florida Department of Transportation (FDOT) is preparing to let a Design/Build contract for one segment of I-75. The Design/Build project letting is currently scheduled for July 18, 2013.

FHWA approved a Design Change and Right of Way Reevaluation on July 11, 2012. At the time of the project letting, it would be less than three years since the approval of the reevaluation. We have reviewed the field conditions along with the Phase II construction plans contained within the project Request for Proposal (RFP) and have determined the current design remains consistent with the previously approved design. Therefore, this approval is still valid and the Advance to Construction Reevaluation can be approved without further analysis. We have attached a document with the Planning Consistency table and support information. For your convenience, we also attached the original approved Design Change and Right of Way Reevaluation.

1

If you have any questions, please contact me at 813-975-6496 or email me at robin.rhinesmith@dot.state.fl.us.

Sincerely,

Robin Rhinesmith Environmental Administrator Intermodal Systems Development FDOT District Seven From: Rhinesmith, Robin
To: Rhinesmith, Robin

Date: Monday, May 20, 2013 10:03:10 AM

From: Rhinesmith, Robin

Sent: Wednesday, January 09, 2013 10:21 AM

To: Nahir.DeTizio@dot.gov

Cc: Bogen, Kirk

Subject: FPN 258736-2 - I-75 from north of CR 54 to north of SR 52 -

Advance to Construction Reevaluation

Attachments: 258736-2_I-75CSTReevalPastDocumentAttachment20121231.pdf;

258736-2 I-

75CSTReevalPlanConsistencyAttachment 20130109.pdf

To: David Hawk, Acting Division Administrator - FHWA Florida Division

Attention: Nahir DeTizio, District 7 Transportation Engineer

January 9, 2013

ADVANCE TO CONSTRUCTION REEVALUATION

Original Type 2 Categorical Exclusion project limits:

I-75 from south of State Road (SR) 56 to north of SR 52

Financial Project No.: 258736-1

Federal Aid Project No.: NH-75-1(91)275

Segment being advanced:

I-75 from north of County Road (CR) 54 to north of SR 52

Financial Project No.: 258736-2

Federal Aid Project No.: NH-75-1(91)275

The Florida Department of Transportation (FDOT) is preparing to let a Design/Build contract for one segment of I-75. The Design/Build project letting is currently scheduled for July 18, 2013.

FHWA approved a Design Change and Right of Way Reevaluation on July 11, 2012. At the time of the project letting, it would be less than three years since the approval of the reevaluation. We have reviewed the field conditions along with the Phase II construction plans contained within the project Request for Proposal (RFP) and have determined the current design remains consistent with the previously approved design. Therefore, this approval is still valid and the Advance to Construction Reevaluation can be approved without further analysis. We have attached a document with the Planning Consistency table and

support information. For your convenience, we also attached the original approved Design Change and Right of Way Reevaluation.

If you have any questions, please contact me at 813-975-6496 or email me at robin.rhinesmith@dot.state.fl.us.

Sincerely,

Robin Rhinesmith Environmental Administrator

Intermodal Systems Development

FDOT District Seven

I. **GENERAL INFORMATION** (originally approved document)

Reevaluation Phase: Construction Reevaluation a.

b. Document Type and Date of Approval: Type 2 Categorical Exclusion (Type 2 CE) and approved on November 27, 2000; Design Change Reevaluation approved on February 2, 2004; and Design Change and Advance to Right of Way Reevaluation approved on July 11, 2012 (see Attachment)

Project Numbers: NH-75-1(91)275 c. <u>258736 1</u>

N/A State Federal Aid Financial Project

- d. Project Local Name, Location and Limits: I-75 from south of State Road (SR) 56 to north of SR 52; Pasco County, Florida
- Segments of Highway Being Advanced: I-75 from north of County Road (CR) 54 e. to north of SR 52; (Segment C); Financial Project Number (FPN) 258736 2. FAP # NH-75-1(91)275. See attached July 11, 2012 Reevaluation Project Location Map [Figure 1])
- f. Project Segment Planning Consistency:

Plan Consistency for Project Segment (FPN 258736-2: I-75 from north of CR 54 to north of SR 52)

| Currently Adopted LRTP | 2035 Pasco County Metropolitan Planning Organization (MPO) Long Range Transportation Plan (LRTP), adopted December 10, 2009, amended on June 14, 2012 and October 11, 2012, Table 7-3 Committed Roadway Improvements | | | | | | | |
|------------------------------|--|---|---|--|----------|--|--|--|
| Y/N | Yes - ROW \$ 40,392,054 Committed in FY 2009-2014 (amended June 14, 2012) CST \$83,447,832 Committed in FY 2009-2014 (amended October 11, 2012) | | | | | | | |
| Phase | Currently Approved TIP | Approved Approved | | TIP/STIP FY | Comments | | | |
| PE (Final Design) | Completed | Completed | Completed | Completed | Ongoing | | | |
| ROW | TIP 7/1/2012- 6/30/2017 Adopted 6/14/2012 Page 35 | STIP 7/1/2012- 6/30/2016 Date: 11/06/2012 Page 212 | TIP \$11,973,446 STIP \$7,650,960 TIP \$20,178,853 STIP 24,201,339 TIP & STIP \$8,239,755 | <2013 <2013 2013 2013 2014 | Ongoing | | | |
| Construction (Designbuild) | TIP 7/1/2012- 6/30/2017 Amended 10/11/2012 Amendment # AM 13-05 | STIP 7/1/2013- 6/30/2017 Date: 12/18/12 Amendment# 13-04 | TIP & STIP \$83,584,232 | 2014 | | | | |

See **Attachment** for support information.

Name of Analyst: Robin Rhinesmith g.

ATTACHMENT

LRTP – TIP – STIP Support information

Table 7-3: 2009-2014 Committed Roadway Improvements
Pasco County 2035 LRTP Cost Affordable Plan (Roadways)

Pasco MPO LRTP - Adopted 12-10-2009, Amended on 6/14/2012 & 10/10/2012

| | | | Land | 26 | | | | Voa | r of Expenditu | ire Cost | | |
|------------------------------------|---------------------------------------|--------------------------------------|----------------------------|----------|--|------------------------------|-----------------------|---------------|---------------------|--------------------------------|---------------------|--------------------------------|
| | | | Existing + | Improved | Funding | | | Total | | | | |
| | | | · · | · | | | | | ĺ | | | |
| Facility | From | То | Committed | Lanes | Source | Cost | Time Period | Cost | Time Period | Cost | Time Period | |
| Committed Projects (2009 to 2014) | | | | | | | | | | | | |
| Bell Lake Rd | Alpine Rd | Collier Pkwy | 2U | | | \$ 20,000 | Committed | \$ 197,475 | Committed | \$ 682,565 | Committed | \$ 900,040 |
| C.R. 52A (CLINTON AVE) | C.R. 41 (FT KING HWY) | U.S. 301 | 4D | | | \$ 543,600 | Committed | \$ 5,436,148 | Committed | \$ 12,089,134 | Committed | \$ 18,068,882 |
| C.R. 54 (E) | OLD PASCO RD | SR 581 | 6D | | | \$ 260,749 | Committed | \$ - | Committed | \$ 5,209,076 | Committed | \$ 5,469,825 |
| C.R. 54 (E) | U.S. 301 (GALL BLVD) | WIRE/23RD ST | 4D/2U | | | \$ 403,940 | Committed | \$ 1,385,000 | Committed | \$ - | Committed | \$ 1,788,940 |
| Centennial Rd | US-301 | | Intersection | | | \$ 10,000 | Committed | | Committed | \$ 133,333 | Committed | \$ 156,401 |
| Clinton Ave | | Ft King | 2D | | | \$ 172,869 | Committed | \$ 2,750,035 | Committed | \$ 4,306,526 | Committed | \$ 7,229,430 |
| COLLIER PKWY | PARKWAY BLVD | HALE | 4D | | | \$ 344,776 | Committed | \$ - | Committed | \$ 15,043,087 | Committed | \$ 15,387,863 |
| COLLIER PKWY | HALE | PINES PKWY | 2U | | | \$ 932,995 | Committed | \$ 3,408,309 | Committed | \$ 2,836,617 | Committed | \$ 7,177,921 |
| Congress/Orchid/Lake/Pine Hill | 1.75 | | Intersection | | | \$ 424,110 | Committed | \$ 349,001 | Committed | \$ 1,494,722 | Committed | \$ 2,267,833 |
| CR 54 CR 579A (PROSPECT) | I-75 W OF INTERSECTION | S OF CLINTON AVE | Bridge Widen/Resurface | | | ъ - | Committed | - | Committed | \$ 3,876,752 \$ 986,500 | Committed | \$ 3,876,752 \$ 986,500 |
| DECUBELLIS | RIVERRIDGE | TOWNCENTER | 4D | | | \$ 223,586 | Committed | \$ 656,015 | Committed | \$ 1.713.031 | Committed | \$ 2,592,632 |
| Denton Denton | East Rd | TOWNCENTER | Intersection | | | \$ 223,360 | Committed | | Committed | \$ 1,695,000 | Committed | \$ 1,695,000 |
| East Rd | Sherman Dr | County Line | Realignment | | | \$ 238,835 | Committed | \$ 1,009,324 | Committed | \$ 1,623,624 | Committed | \$ 2,871,783 |
| Elementary School | Hicks Rd | Carl St | Level & Widen | | | \$ 94,640 | Committed | \$ - | Committed | \$ 1,853,441 | Committed | \$ 1,948,081 |
| Embassy Blvd | Moorehead Ln | | Median Mod. | | | \$ 10,000 | Committed | \$ - | Committed | \$ 56,500 | Committed | \$ 66,500 |
| Fox Hollow Dr | Moorehead Ln | | Signal | | | + 10,000 | | \$ - | Committed | \$ 194,287 | Committed | \$ 194,287 |
| Grand Blvd | Cecelia Dr | | Signal | | | \$ 40,830 | Committed | \$ 200,000 | Committed | \$ 992,196 | Committed | \$ 1,233,026 |
| High School | Cricket St | Chicago Ave | Extend & Widen | | | \$ - | Committed | \$ - | Committed | \$ 1,180,865 | Committed | \$ 1,180,865 |
| High School | Sweetbriar Blvd | Anclote Blvd | Extend & Resurface | | | \$ 69,512 | Committed | \$ - | Committed | \$ 956,736 | Committed | \$ 1,026,248 |
| Hudson Ave | Little Rd | | Intersection | | | \$ 10,000 | Committed | \$ 17,500 | Committed | \$ 1,186,500 | Committed | \$ 1,214,000 |
| Hudson Ave | US-19 | | Intersection | | | \$ 10,000 | Committed | \$ - | Committed | \$ 291,822 | Committed | \$ 301,822 |
| l - 75 | | S OF SR 56 | 12F | | | \$ - | Committed | • | Committed | | | \$ 43,987,985 |
| 1 - 75 | N OF SR/CR 54 | N OF SR 52 | 6D | | | | Committed | | Committed | \$ 83,447,832 | Committed | , , , |
| l - 75 | | N OF CR 54 | Add Lanes | | | | Committed | \$ 4,763,151 | Committed | | | \$ 4,763,151 |
| l - 75 | N OF SR 52 | S OF CR 476B (SUMTER) | Study | | | \$ 65,000 | | 00.054.000 | 0 | A 57.005.700 | | \$ 65,000 |
| l - 75 | N OF SR52 | PASCO/HERNANDO CO | Add Lanes | | | | Committed | \$ 26,951,830 | | . , , | | \$ 84,237,623 |
| I-75 | CR 54 | C OF CD FG | Interchange | | | | Underway | | Underway | \$ 750,000 | Underway | |
| I-75 | S OF 175/1275 INTCHG N OF CR 54 | S OF SR 56 SR 52 | Interchange Resurfacing | | | | | | | \$ 43,987,985 \$ 2,121,593 | Committed Committed | \$ 43,987,985 \$ 2,121,593 |
| I-75 I-75 | SR 52 | PASCO/HERNANDO CO | Resurfacing | | | | | <u> </u> | | \$ 4,155,416 | Committed | \$ 4,155,416 |
| Lake Patience | Oakstead | US-41 | 2D | | | \$ - | Committed | \$ 6,750,000 | Committed | \$ 14,860,250 | Committed | \$ 21,610,250 |
| Little Rd | Ross Ln | 00 41 | Signal Project | | | \$ 26,000 | Committed | \$ - | Committed | \$ 297.307 | Committed | \$ 323,307 |
| Little Rd | Seeley | | Signal Project | | | \$ 26,404 | Committed | \$ - | Committed | \$ 310,995 | | \$ 337,399 |
| Little Rd | St Lawrence Dr | | Signal project | | | | Committed | \$ - | Committed | | Committed | |
| Main St | Congress | Rowan | 2D | | | | Committed | | Committed | | | |
| Maint., Misc Signals | | | Misc | | | \$ - | Committed | | Committed | | | |
| Maint., Misc Signals | | | Misc | | | \$ - | Committed | | Committed | | | \$ 4,266,188 |
| Maint., Misc Signals | | | Misc | | | \$ - | Committed | \$ - | Committed | \$ 5,881,571 | Committed | \$ 5,881,571 |
| Maint., Misc Signals | | | Misc | | | \$ - | Committed | \$ - | Committed | \$ 6,276,159 | | \$ 6,276,159 |
| Maint., Misc Signals | | | Misc | | | \$ - | Committed | | Committed | \$ 6,075,663 | | |
| Milestretch Dr | Arcadia Rd | | Intersection | | | \$ 44,383 | Committed | | Committed | \$ 691,560 | | |
| Moon Lake Rd | SR-52 | | Intersection | | | \$ 14,074 | Committed | | Committed | | | |
| Perrine Ranch Rd | | Seven Springs Blvd | Safety | | | \$ - | Committed | | Committed | | | \$ 769,658 |
| Perrine Ranch Rd | Grand Blvd | | Intersection | | | \$ - | Committed | | Committed | | | |
| Perrine Ranch Rd | Seven Springs Blvd | MOON LAKE DD | Intersection | | | \$ 575,279 | | \$ 1,583,406 | Committed | , , , , , , | | \$ 4,195,755 |
| RIDGE RD | LITTLE RD | MOON LAKE RD | 4D | | | Φ - | Committed | ф - | Committed | | | \$ 38,000,000 |
| RIDGE RD EXT S.R. 52 | C.R. 587 (MOON LAKE) I-75 SB RAMPS | SUNCOAST PKWY BOYETTE RD (MCKENDREE) | 4D 4D | | - | \$ 4,339,744 \$ 6,979,675 | Underway Committed | \$ 34,898,369 | Committed | \$ 51,327,876 \$ 34,898,369 | | \$ 55,667,620 \$ 76,776,413 |
| S.R. 52 S.R. 54 | | (Ashley) W MEADOWBROOK DR | 4D Intersection | | | \$ 6,979,675 | Underway | | Committed Committed | \$ 34,898,369 | | |
| S.R. 54 S.R. 54 | | (Ashley) W MEADOWBROOK DR | Intersection | | | ψ 123,134 | Committed | Ψ - | Committed | • | | |
| S.R. 54 S.R. 54/C.R. 54 | WEST OF SR 581 | C.R. 577 (CURLEY RD) | 6D | | 1 | \$ - | Committed | \$ 60,145,264 | Underway | • | | |
| S.R. 54/C.R. 54 S.R. 54/C.R. 54 | WEST OF SR 581 | C.R. 577 (CURLEY RD) | 6D | | 1 | \$ - | Committed | | Committed | | | |
| Shady Hills | Peace Blvd | O.R. OFF (OURLET RD) | Intersection | | | \$ 132,473 | | | | | | |
| SR 52 | | US 41 | Resurfacing | | | Ψ 102,710 | Committee | ψ 3/3,1/0 | Committee | \$ 4,959,537 | | |
| 011.02 | I CI OCITOCACITIANI | 00 11 | resurracing | <u> </u> | | | L | ı | | Ψ ¬,υυυ,υυ1 | Committed | Ψ +,505,007 |



Florida Department Of Transportation

Federal Aid Management Office James Jobe - Manager TIP Amendment 13-05
Signed by Pasco MPO 12/6/12
and
STIP Amendment 13-04
Approved 12/18/12 by FHWA

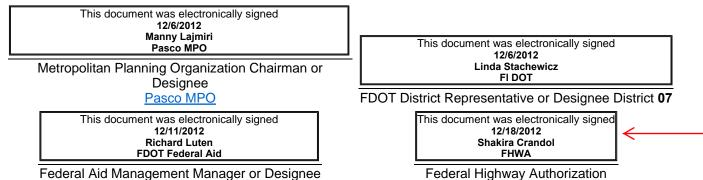
STIP Amendments

| Manually Approved STIP Amendments | | | | | | | |
|--|--|--|--|--|--|--|--|
| Fiscal Year: 2013 | | | | | | | |
| STIP Report Sorted by Amendment Number Select a STIP Amendment Number to View | | | | | | | |
| Item Segment: 258736 - 2 Search | | | | | | | |
| Amendment # Date Assigned MPO Name Project Name Close 13-04 10/11/2012 Pasco MPO 258736-2 I-75 from N of SR 54 to N of SR 52 | | | | | | | |
| Close 13-04 10/11/2012 Pasco MPO (258736-2 I-75 from N of SR 54 to N of SR 52) | | | | | | | |
| Reset | | | | | | | |
| The preparation of this report has been financed in part through grant[s] from the Federal Highway Administration and Federal Transit Administration, U.S. Department of Transportation, under the State Planning and Research Program, Section 505 [or Metropolitan Planning Program, Section 104(f)] of Title 23, U.S. Code. | | | | | | | |
| The contents of this report do not necessarily reflect the official views or policy of the U.S. Department of Transportation. | | | | | | | |
| Transportation Improvement Program Amendment STIP Amendment Number:13-04 FY2012/13 - 2016 /17 | | | | | | | |
| ** This STIP is in an MPO Area ** TIP Page Number: 13-05 | | | | | | | |

On **Thursday, October 11, 2012**, the **Pasco MPO** Metropolitan Planning Organization amended the Transportation Improvement Program that was developed and adopted in compliance with Title 23 and Title 49 in a continuing, cooperative and comprehensive transportation planning process as a condition to the receipt of federal assistance.

The amendment does not adversely impact the air quality conformity or financial constraints of the STIP.

The STIP Amendment is consistent with the Adopted Long Range Transportation Plan. (Page Number: 2-6)



STIP amendment criteria:

A - The change adds new individual projects to the current STIP

TIP Amendment 13-05 Signed by Pasco MPO 12/6/12 and

An air conformity determination must be made by the MPO on amended projects withing the MPO and amended projects withing the MPO on amended projects within the MPO on amended

E - The MPO is not in an air quality non-attainment or maintenance area.

Project Name258736-2 I-75 from N of SR 54 to N of SR 52

| Project Name258736-2 | | | | 01 31 34 | to N of Siv | . J <u>Z</u> | | | | |
|--------------------------------|-------|-------|-----------|-------------|---------------|------------------------------|------------------|---------------|---------------|----------------|
| Status | ITEM | _ | Ver | Description | | | | | | |
| | | Fund | Phase | < FY 2013 | FY 2013 | FY 2014 | FY 2015 | FY 2016 | FY 2017 | > FY 2017 |
| Original STIP | | | | | | | | | | |
| | | | | Not Availa | ble | | | | | |
| | | | | 0.00 | 0.00 | 0.00 | 0.00 | 0.00 | 0.00 | 0.00 |
| Proposed Project | 2587 | 736 2 | ΑМ | | NES, INCLUDE | H OF SR/CR 5 S SR 52 INTE | | | | |
| $\left\langle \right\rangle$ | | ACN | PDSB | 0.00 | 0.00 | 83,584,232.00 | 0.00 | 0.00 | 0.00 | 0.00 |
| | | | PE | 33,058.00 | 550,000.00 | 0.00 | 0.0 0 | 0.00 | 0.00 | 0.00 |
| Funding Source After Change | 1904 | 137 1 | AD | STATEWIL | E CONTINGE | NCY FUND | | | | |
| | | ACN | PCST | 0.00 | 43,619,221.00 | 67,826,225.00 | 65,905,498.00 | 25,561,185.00 | 13,712,735.00 | 298,365,631.00 |
| | | DI | PE | 0.00 | 1,210,462.00 | 5,000,000.00 | 0.00 | 0.00 | 5,775,151.00 | 11,089,495.00 |
| Funding Source Balan Change | ice E | 3efo | re | 33,058.00 | 45,379,683.00 | 156,410,457.00 | 65,905,498.00 | 25,561,185.00 | 19,487,886.00 | 309,455,126.00 |
| Funding Source Balan Change | ice A | After | | | 44,829,683.00 | 72,826,225.00 | 65,905,498.00 | 25,561,185.00 | 19,487,886.00 | 309,455,126.00 |
| Net Change to Fundin | g So | ourc | е | -33,058.00 | -550,000.00 | -83,584,232.00 | | | | |
| Proposed Project Befo | ore (| Char | ige | | | | | | | |
| Proposed Project After Change | | | | 33,058.00 | 550,000.00 | 83,584,232.00 | | | | |
| Net Change to Project | t | | | 33,058.00 | 550,000.00 | 83,584,232.00 | | | | |
| Net Change to Fundin | g So | ourc | е | -33,058.00 | -550,000.00 | -83,584,232.00 | | | | |
| Net Change to Proposed Project | | | 33,058.00 | 550,000.00 | 83,584,232.00 | | | | | |
| Net Change to STIP | | | | | | | | | | |

View in Print Suitable Format

Accessibility | Acronyms | Frequently Asked Questions | Governor's Office | Privacy Policy |
Statement of Agency

Note: Information on this web page may, at times, be temporarily unavailable due to scheduled maintenance. If you receive an error message, please try again at a later point in time. If you continue to experience problems, please contact our office using the contact information below.

This site is maintained by the Florida Department of Transportation Office of Work Progam and Budget - Federal Aid Management Office.
605 Suwannee Street, MS 21, Tallahassee, Florida 32399.

For additional information please e-mail questions or comments to: (Richard Luten: Richard.Luten@dot.state.fl.us or call 850-414-4463)

Office Home: Office of Work Program and Budget
Florida Department of Transportation Home
MyFlorida
Copyright © 1996-2013
Florida Department of Transportation



ATTACHMENT B

Pages from the approved Design Change & Advance to Right of way Re-evaluation

I. GENERAL INFORMATION (originally approved document)

- a. Reevaluation Phase: Design Change and Right of Way Acquisition Reevaluation
- b. Document Type and Date of Approval: <u>Type 2 Categorical Exclusion</u> (Type 2 CE) and approved on November 27, 2000; and Design Change Reevaluation approved on February 2, 2004; (see Attachment B)
- c. Project Numbers: <u>N/A</u> NH-75-1(91)275 <u>258736 1</u>

State Federal Aid Financial Project

- d. Project Local Name, Location and Limits: <u>I-75 from south of State Road (SR) 56</u> to north of SR 52; Pasco County, Florida
- e. Segments of Highway Being Advanced: <u>I-75 from north of County Road (CR) 54</u>
 to north of SR 52; (Segment C); Financial Project Number (FPN) 258736 2.
 FAP # NH-75-1(91)275. See attached Reevaluation Project Location Map
 [Figure 1])
- f. Project Segment Planning Consistency:

Plan Consistency for Project Segment (FPN 258736-2: I-75 from north of CR 54 to north of SR 52)

| Currently Adopted LRTP | 2035 Pasco County Metropolitan Planning Organization (MPO) Long Range Transportation Plan (LRTP), adopted December 10, 2009, Table 3-1-1 | | | | | | | | |
|------------------------------|--|--|---|------------------------------|--|--|--|--|--|
| Y/N | | Yes - ROW \$ 5,823,288 in FY 2009-2014 and \$117,708,000 in FY 2016-2020 CST \$78,558,000 in FY 2021-2025 | | | | | | | |
| Phase | Currently Approved TIP Currently Approved STIP | | TIP/STIP \$ | TIP/STIP FY | Comments | | | | |
| PE (Final Design) | Completed | Completed | Completed | Completed | Ongoing | | | | |
| ROW | 7/1/2011- 6/30/2016 TIP Amended 5/10/2012 Page AM 12-9 | 7/1/2011- 6/30/2016 STIP Amended 5/25/2012 #12-13 | TIP & STIP-\$6,738,877 TIP & STIP-\$5,234,569 TIP & STIP-\$20,178,853 TIP & STIP-\$8,239,755 | 2012 2013 2014 2015 | | | | | |
| Construction | N/A | N/A | N/A | N/A | Construction funding is not presently listed in the currently approved TIP or STIP | | | | |

See Attachment D for support information.

g. Name of Analyst: Robin Rhinesmith

II. CONCLUSION AND RECOMMENDATION

The above environmental document has been reevaluated as required by 23 Code of Federal Regulations (CFR) 771 and the *Project Development and Environment Manual* of the Florida Department of Transportation (FDOT). A public hearing was held on December 8, 2011. The hearing transcript is attached to this determination (Attachment C) and a summary of the public input is included in Section VIII. Through the reevaluation, it was determined that no substantial changes have occurred to the social, economic, or environmental impacts of the proposed action that would significantly affect the quality of the human environment. Therefore, the original Administrative Action remains valid.

It is recommended that the project identified herein be advanced to the next phase of project development.

REVIEWER SIGNATURE BLOCK

District Representative

 $\frac{1}{1}$ Date

III. FHWA CONCURRENCE BLOCK

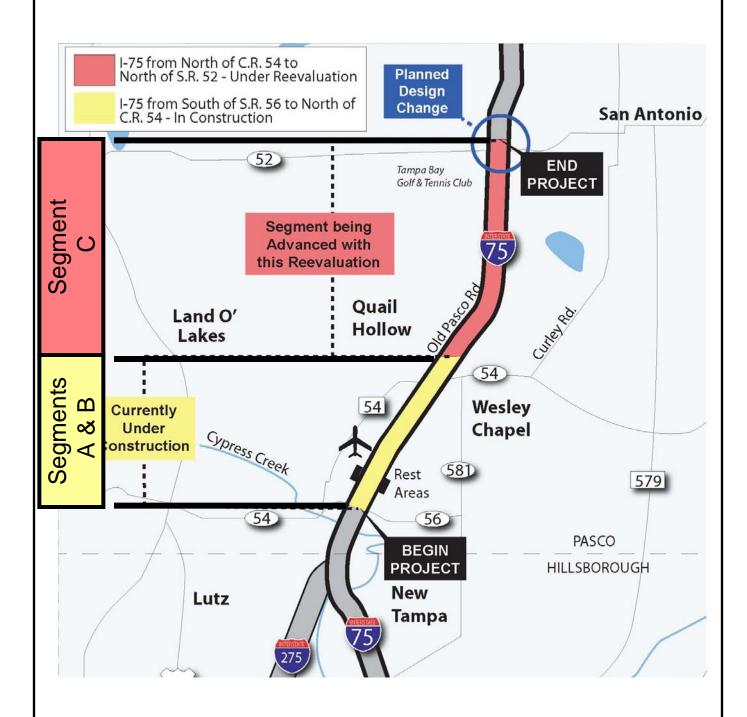
Federal Highway Administration, Division Administrator

 $\frac{7}{10}$ Date

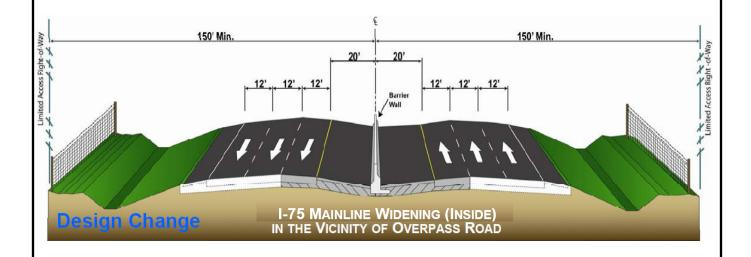
Design Change/ROW Reevaluation Checklist Page - 7/11/2012

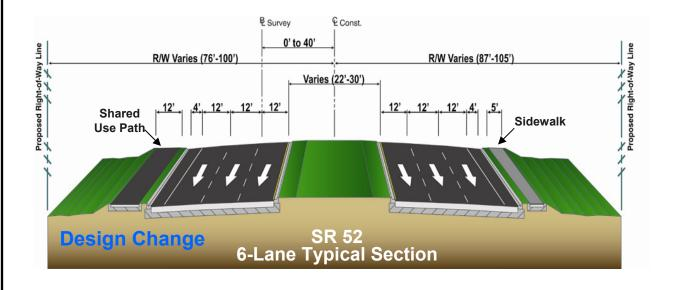
IV. CHANGE IN IMPACT STATUS OR DOCUMENT COMPLIANCE

| A. | SOCIAL IMPACTS: | YES/NO | COMMENTS |
|-----------|----------------------------------|-----------|------------------|
| | 1. Land Use Changes | ()(X) | See Attachment A |
| | 2. Community Cohesion | () (X) | See Attachment A |
| | 3. Relocation Potential | (X) () | See Attachment A |
| | 4. Community Services | () (X) | See Attachment A |
| | 5. Title VI Consideration | (X) () | See Attachment A |
| | 6. Controversy Potential | () (X) | See Attachment A |
| | 7. Utilities & Railroads | () (X) | See Attachment A |
| В. | CULTURAL IMPACTS: | | |
| | 1. Section 4(f) Lands | ()(X) | See Attachment A |
| | 2. Historic Sites/Districts | () (X) | See Attachment A |
| | 3. Archaeological Sites | () (X) | See Attachment A |
| | 4. Recreation Areas | () (X) | See Attachment A |
| | 5. Pedestrian/Bicycle Facilities | ()(X) | See Attachment A |
| C. | NATURAL ENVIRONMENT | : | |
| | 1. Wetlands | ()(X) | See Attachment A |
| | 2. Aquatic Preserves | ()(X) | See Attachment A |
| | 3. Water Quality | ()(X) | See Attachment A |
| | 4. Outstanding Florida Waters | ()(X) | See Attachment A |
| | 5. Wild and Scenic Rivers | ()(X) | See Attachment A |
| | 6. Floodplains | ()(X) | See Attachment A |
| | 7. Coastal Zone Consistency | ()(X) | See Attachment A |
| | 8. Coastal Barrier Islands | ()(X) | See Attachment A |
| | 9. Wildlife and Habitat | ()(X) | See Attachment A |
| | 10. Essential Fish Habitat | ()(X) | See Attachment A |
| | 11. Farmlands | ()(X) | See Attachment A |
| | 12. Visual/Aesthetics | $()\;(X)$ | See Attachment A |
| D. | PHYSICAL IMPACTS: | | |
| | 1. Noise | (X)() | See Attachment A |
| | 2. Air | () (X) | See Attachment A |
| | 3. Construction | () (X) | See Attachment A |
| | 4. Contamination | () (X) | See Attachment A |
| | 5. Navigation | () (X) | See Attachment A |









I-75 Design Change Reevaluation From north of CR 54 to north of SR 52

Design WPI Segment No.: 258736-2

Pasco County

Typical Sections showing Design Changes I-75 and SR 52

Figure 2