Project Advisory Group Meeting #3 West Busch Boulevard (SR 580) Corridor Study from North Dale Mabry Highway to North Nebraska Avenue Hillsborough County, Florida FDOT Financial Project ID Number: 435908-1-22-01 North Tampa Branch Library January 23, 2018 – 10:00 am to 12:00 pm





Review of the Public Visioning Workshop




Public Visioning Workshop

• November 16, 2017

- ≈ 5:30 p.m. 7:30 p.m.
- ≈ Open house format
- ≈ Christian Family Church

Invitation Statistics

- ≈ 33 Elected Officials
- ≈ 115 Appointed Officials
- pprox 10 Native American Tribes
- ≈ 1255 Property Owners
- ≈ 642 Current Residents





Public Visioning Workshop

- 5 Stations:
 - ≈ Station 1: 10 minute Project Introduction Video
 - ≈ Station 2: Existing Conditions displays
 - Project location map
 - Existing typical sections
 - Crash map
 - Bicycle and pedestrian counts
 - Existing and future (no-build) traffic LOS
 - ≈ Station 3: Concerns and Issues (sticky-note exercise)
 - ≈ Station 4: Developing the Corridor Vision (goals and objectives dot exercise)
 - ≈ Station 5: Potential Improvements (dot exercise)
 - ≈ Station 6: **Comments** user preference surveys and comment forms













Visioning Workshop Video

• Watch presentation video



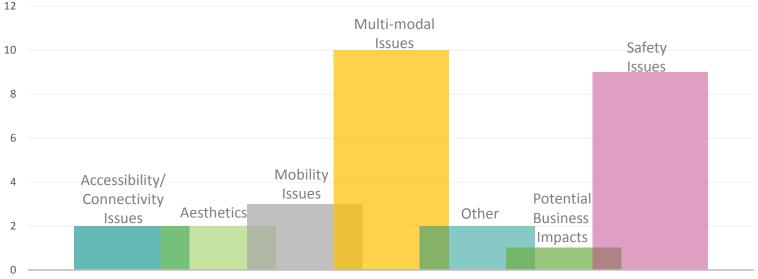
Feedback at the Workshop

- 2 Comment forms
- No responses to preference survey
- High participation at the interactive board stations



Feedback at the Workshop: Concerns and Issues Sticky-note exercise

- Hardcopy plots and a SmartBoard to record feedback
- 29 comments provided
- Study team added this feedback to the Wiki-mapping tool



Sticky-note exercise feedback categories



Feedback at the Workshop: Concerns and Issues Sticky-note exercise

Safety concerns

- ≈ Safety issues at the N. Dale Mabry ramp
- ≈ Vehicles travel above speed limit
- ≈ Two-way left turn lanes are used as a travel lane
- Multi-modal concerns
 - ≈ Safety concerns for pedestrians and bicyclists due to high # of driveways
 - ≈ School bus and HART drop-off and pick-up locations
 - ≈ Sidewalk gaps
 - ≈ Crosswalks are not well marked and do not feel safe to cross
 - ≈ Concerns about the amenities provided at the bus stops (specifically eastbound)

• Traffic concerns

- ≈ Signal timing
- ≈ Congestion at intersections
- ≈ Difficulty of getting into/out of driveway near Mossvale Lane/ White Trout Lake proposed development
- Aesthetic improvements (lighting, raised medians and landscaping)



Feedback at the Workshop: Developing the Vision

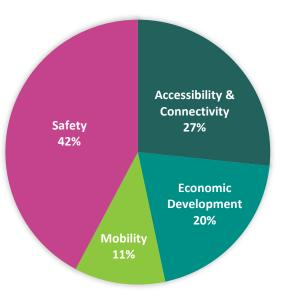
Developing the Corridor Vision

Now we want to know what is important to you! Help us shape the future vision of the West Busch Boulevard Corridor. Vote for the goals and objectives presented here, or add in your own!

My Vision is for a West Busch Boulevard where...

Transit users have shade and comfortable amenities ACCESSIBILITY CONNECTIVI A continuous sidewalk runs the length of the corridor Bicycle connectivity is enhanced to adjacent homes and businesses Safe and frequent options are provided for pedestrians and bicyclists to cross the corridor \star Aesthetic enhancements provide shade and adds beauty to the corridor DEVELOPMENT ECONOMIC The corridor adds a unique and inviting character to the community Existing businesses are preserved along the corridor 🐁 😹 🗝 🙀 The roadway attracts reinvestment into the corridor and surrounding areas -Travelers experience efficient and reliable travel times 🖗 MOBILITY Facilities are ADA compliant Congestion is reduced on the corridor 🚓 Citizens with limited mobility have enough time to cross the street 化装盘 Crashes occur less frequently and are not as severe Drivers slow down to a safe speed SAFETY Increased lighting improves visibility for drivers and pedestrians Children can travel to and from school safely, regardless of mode of travel Consolidated driveways reduce conflict points for vehicles and pedestrians 🛛 🔅 👘 👘 👘 ۹Ô

RESPONSES BY GOAL





WEST BUSCH BOILEVARD STUDY

PAG Exercise: Feedback helped shape the draft corridor vision statement – now we will refine it.

Busch Boulevard is a corridor that offers safe

and comfortable access both through and

across the corridor for all users, regardless of

their transportation mode of choice.



Feedback at the Workshop: Potential Improvements

Potential Improvements

ABUSCH CH

The limited available right-of-way along the corridor means that many potential improvements can not be accommodated without impacting adjacent properties. Please help prioritize the list of possible improvements below using the provided stickers to indicate your top five desired improvements for the corridor, with "#1" being the most preferred improvement.



- Top preferred improvements:
 - ≈ Lower the speed limit
 - ≈ Create a pedestrian-only phase at key intersections
 - ≈ Improve traffic signal timing
 - ≈ Construct wide sidewalk/ complete sidewalk gaps



Potential Spot Improvements – near term and within existing R/W

• SEE ROLL PLOTS for EACH ROADWAY SEGMENT



PAG Exercise: Revisit the Corridor Vision Statement

Busch Boulevard is a corridor that offers safe

and comfortable access both through and

across the corridor for all users, regardless of

their transportation mode of choice.



Next Steps



Next Steps for the Project Team

- Refine range of alternatives
 - Near-term improvements
 - Long-term improvements requires further study.
- Schedule coordination meetings with agency partners: MPO, Hillsborough Co, City of Tampa
- Conduct Alternatives Public Meeting Spring 2018



Next Steps for the Project Advisory Group

- Collect pertinent data points for the Project Team.
- Attend PAG #4
 - ≈ Summer 2018
 - ≈ Report on final near-term and long-term decisions



Next Steps - Schedule

SR 580/Busch Boulevard from North Dale Mabry Highway to North Nebraska Avenue Corridor Study

PUBLIC INVOLVEMENT PLAN SCHEDULE

ACTIVITY		2017										2018								
	Mar	Apr	May	June	July	Aug	Sept	Oct	Nov	Dec	Jan	Feb	Mar	April	May	June	July	Aug	Sept	
Notice to Proceed - Project Begins	×																			
Develop Public Involvement Plan																				
Mailing List																				
Elected Officials/Agency Kick-off Meeting				×																
Project Advisory Group (PAG) Meetings																				
Corridor Visioning Workshop									×											
Alternatives Public Meeting													×							
Final Corridor Alternatives & Strategies Report																				
																\square		\square		



Questions????

